

# Massachusetts Department of Environmental Protection Source Water Assessment and Protection (SWAP) Report for

## **Dracut Water Supply District**

### What is SWAP?

The Source Water Assessment and Protection (SWAP) program, established under the federal Safe Drinking Water Act, requires every state to:

- inventory land uses within the recharge areas of all public water supply sources;
- assess the suscepti bility of drinking water sources to contamination from these land uses; and
- publicize the results to provide support for improved protection.

## Susceptibility and Water Quality

Susceptibility is a measure of a water supply's potential to become contaminated due to land uses and activities within its recharge area.

A source's susceptibility to contamination does *not* imply poor water quality.

Water suppliers protect drinking water by monitoring for more than 100 chemicals, disinfecting, filtering, or treating water supplies, and using source protection measures to ensure that safe water is delivered to the tap.

Actual water quality is best reflected by the results of regular water tests. To learn more about your water quality, refer to your water supplier's annual Consumer Confidence Reports.

## **Table 1: Public Water System Information**

PWS Name	Dracut Water Supply District			
PWS Address	59 Hopkins Street			
City/Town	Dracut, Massachusetts 01826			
PWS ID Number	3079000			
Local Contact	Gary McCarthy - Superintendent			
Phone Number	(978) 957-0441			

## Introduction

We are all concerned about the quality of the water we drink. Drinking water wells may be threatened by many potential contaminant sources, including storm runoff, road salting, and improper disposal of hazardous materials. Citizens and local officials can work together to better protect these drinking water sources.

## **Purpose of this report:**

This report is a planning tool to support local and state efforts to improve water supply protection. By identifying land uses within water supply protection areas that may be potential sources of contamination, the assessment helps focus protection efforts on appropriate Best Management Practices (BMPs) and drinking water source protection measures.

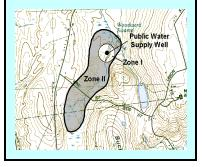
Refer to Table 3 for Recommendations to address potential sources of contamination. Department of Environmental Protection (DEP) staff are available to provide information about funding and other resources that may be available to your community.

#### This report includes the following sections:

- 1. Description of the Water System
- 2. Land Uses within Protection Areas
- 3. Source Water Protection Conclusions and Recommendations
- 4. Appendices

## What is a Protection Area?

A well's water supply protection area is the land around the well where protection activities should be focused. Each well has a Zone I protective radius and a Zone II protection area.



## Section 1: Description of the Water System

<b>Zone II #:</b> 555	Susceptibility: Moderate	
Well Names	Source IDs	
New Boston Road Well #2	3079000-02G	
New Boston Road Well #1	3079000-03G	

Zone II #: 556 Susceptibility: High

Well Names	Source IDs
Frost Road Well #1	3079000-04G
Frost Road Well #2	3079000-05G
Frost Road Well #3	3079000-06G
Frost Road Well #4	3079000-07G
Frost Road Well #5	3079000-08G

## Glossary

**Aquifer:** An underground waterbearing layer of permeable material that will yield water in a usable quantity to a well.

**Hydrogeologic Barrier:** An underground layer of impermeable material (i.e. clay) that resists penetration by water.

**Recharge Area:** The surface area that contributes water to a well.

Zone 1: The area closest to a well; a 100 to 400 foot radius proportional to the well's pumping rate. This area should be owned or controlled by the water supplier and limited to water supply activities.

Zone II: The primary recharge area for the aquifer. This area is defined by hydrogeologic studies that must be approved by DEP. Refer to the attached map to determine the land within your Zone II.

The wells for the Dracut Water Supply District are located in two separate Zone IIs that extend over the border into New Hampshire. The New Boston Road Wells are in the northern portion of Dracut near the border with New Hampshire. The Frost Road Wells are located in the northern portion of Tyngsboro near the border with New Hampshire. Frost Road Well #1 (04G) and the New Boston Road Well #2 (02G) are inactive, while the other wells are all active. Each well has a Zone I of 400 feet. The wells are located in aquifers with a high vulnerability to contamination due to the absence of hydrogeologic barriers (i.e. clay) that can prevent contaminant migration. Please refer to the attached map to view the boundaries of the Zone II.

The New Boston Road Well #2 is considered to be producing groundwater under the direct influence of surface water (GWUDI). A GWUDI source could potentially be impacted by contaminants that are transported by surface water features and surface water run-off located within the entire Zone III. Therefore, in addition to the Zone II area, land uses within the remainder of the Zone III are also addressed in this report. See the attached map, which includes the Zone III boundary. For more information please contact the DEP Drinking Water Program or the Public Water Supplier.

All wells have potassium hydroxide added for corrosion control. For current information on monitoring results and treatment, please contact the Public Water System contact person listed above in Table 1 for a copy of the most recent Consumer Confidence Report. Drinking water monitoring reporting data are also available on the web at http://www.epa.gov/safewater/ccr1.html.

## Section 2: Land Uses in the Protection Areas

The Zone IIs for Dracut are primarily a mixture of residential, commercial, and forested land uses (refer to attached map for details). Land uses and activities that are potential sources of contamination are listed in Table 2, with further detail provided in the Table of Regulated Facilities and Table of Underground Storage Tanks in Appendix B.

## Key Land Uses and Protection Issues include:

- 1. Inappropriate activities in Zone I
- 2. Residential land uses
- 3. Transportation corridors
- Hazardous materials storage and use
- 5. Oil or hazardous material contamination sites
- 6. Comprehensive wellhead protection planning

The overall ranking of susceptibility to contamination for the Frost Road wells is high, based on the presence of at least one high threat land use within the water supply protection area as seen in Table 2. The susceptibility of the New Boston Road wells is moderate, based on the presence of at least one moderate threat land use within the water supply protection area, as seen in Table 2.

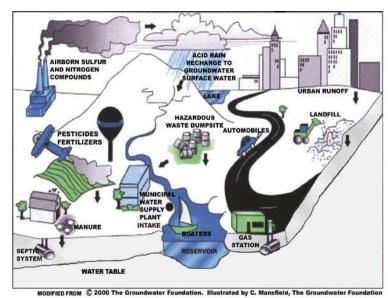


Figure 1: Sample watershed with examples of potential sources of contami-

1. Inappropriate Activities in Zone Is – The Zone I for each of the wells is a 400 foot radius around the wellhead. Massachusetts drinking water regulations (310 CMR 22.00) requires public water suppliers to own the Zone I, or control the Zone I through a conservation restriction. The Zone Is for the seven wells are owned or controlled by the public water system, with the exception of the New Boston Well #1 (03G). Only water supply activities are allowed in the Zone I. However, many public water supplies were developed prior to the Department's regulations and contain non-water supply activities such as homes and public roads. The Zone Is for Dracut only contain water supply

activities, with the exception of the New Boston Well #1 (03G), which contains a portion of one residential property.

## **Zone I Recommendations:**

- ✓ To the extent possible, remove all nonwater supply activities from the Zone Is to comply with DEP's Zone I requirements.
- ✓ Use BMPs for the storage, use, and disposal of hazardous materials such as water supply chemicals and maintenance chemicals.
- ✓ Do not use or store pesticides, fertilizers or road salt within the Zone I.
- ✓ Keep any new non-water supply activities out of the Zone I.
- 2. Residential Land Uses Residential areas are common throughout the Zone IIs. Some of the areas have public sewers, and some use septic systems. If managed improperly, activities associated with residential areas can contribute to drinking water contamination. Common potential sources of contamination include:
- Septic Systems Improper disposal of household hazardous chemicals to septic systems is a potential source of contamination to the groundwater because septic systems lead to the ground. If septic

# When you fertilize the lawn, <u>Remember</u> you're not just fertilizing the lawn.



It's hard to imagine that a green, flourishing lawn could pose a threat to the environment, but the fertilizers you apply to your lawn are potential pollutants! If applied improperly or in excess, fertilizer can be washed off your properly and end up in lakes and streams. This causes algae to grow, which uses up oxygen that fish need to survive. So if you fertilize, please follow directions and use sparingly.

The Massachusetts Department of Eastronmental Processes, One Winter Street, Boston, MA 492108

- systems fail or are not properly maintained they can be a potential source of microbial contamination.
- Household Hazardous Materials Hazardous materials may include automotive wastes, paints, solvents, pesticides, fertilizers, and other substances. Improper use, storage, and disposal of chemical products used in homes are potential sources of contamination.
- **Heating Oil Storage** If managed improperly, Underground and Aboveground Storage Tanks (UST and AST) can be potential sources of contamination due to leaks or spills of the fuel oil they store.
- Stormwater Catch basins transport stormwater from roadways and adjacent properties to the ground. As flowing stormwater travels, it picks up debris and contaminants from streets and lawns. Common potential contaminants include lawn chemicals, pet waste, and contaminants from automotive leaks, maintenance, washing, or accidents.

#### What are "BMPs?"

Best Management Practices (BMPs) are measures that are used to protect and improve surface water and groundwater quality. BMPs can be <u>structural</u>, such as oil & grease trap catch basins, <u>nonstructural</u>, such as hazardous waste collection days or <u>managerial</u>, such as employee training on proper disposal procedures.

## **Residential Land Use Recommendations:**

- ✓ Educate residents on best management practices (BMPs) for protecting water supplies. Distribute the fact sheet "Residents Protect Drinking Water" available in Appendix A and on www.mass.gov/dep/brp/dws/protect.htm, which provides BMPs for common residential issues.
- ✓ Work with planners to control new residential developments in the water supply protection areas.
- ✓ Promote BMPs for stormwater management and pollution controls.
- **3. Transportation Corridors** Route 3A runs through the Frost Road Well Zone II (#556) northeast of the wells. Local roads are common throughout both Zone IIs. Roadway construction, maintenance, and typical highway use can all be potential sources of contamination. Accidents can lead to spills of gasoline and other potentially dangerous transported chemicals. Roadways are frequent sites for illegal dumping of hazardous α other potentially harmful wastes. De-icing salt, automotive chemicals and other debris on roads are picked up by stormwater and wash into catch basins.

## **Transportation Corridor Recommendations:**

- ✓ Identify stormwater drains and the drainage system along transportation corridors. Wherever possible, ensure that drains discharge stormwater outside of the Zone II.
- ✓ Work with the Town and State to have catch basins inspected, maintained, and cleaned on a regular schedule. Street sweeping reduces the amount of potential contaminants in runoff.
- ✓ Work with local emergency response teams to ensure that any spills within the Zone II can be effectively contained.
- ✓ If storm drainage maps are available, review the maps with emergency response teams. If maps aren't yet available, work with town officials to investigate mapping options such as the upcoming Phase II Stormwater Rule requiring some communities to complete stormwater mapping.
- **4. Hazardous Materials Storage and Use** The Zone IIs contain commercial and industrial land uses. Many small businesses and industries use hazardous materials, produce hazardous waste products, and/or store large quantities of hazardous materials in UST/AST. If hazardous materials are improperly stored, used, or disposed, they become potential sources of contamination. Hazardous materials should <u>never</u> be disposed of to a septic system or floor drain leading directly to the ground.

## **Hazardous Materials Storage and Use Recommendations:**

- ✓ Educate local businesses on best management practices for protecting water supplies. Distribute the fact sheet "Businesses Protect Drinking Water" available in Appendix A and on www.mass.gov/dep/brp/dws/protect.htm, which provides BMPs for common business issues.
- ✓ Work with local businesses to register those facilities that are unregistered generators of hazardous waste or waste oil. Partnerships between businesses, water suppliers, and communities enhance successful public drinking water protection practices.

## Benefits of Source Protection

Source Protection helps protect public health and is also good for fiscal fitness:

- Protects drinking water quality at the source
- Reduces monitoring costs through the DEP Waiver Program
- Treatment can be reduced or avoided entirely, saving treatment costs
- Prevents costly contamination clean-up
- Preventing contamination saves costs on water purchases, and expensive new source development

Contact your regional DEP office for more information on Source Protection and the Waiver Program.

## Potential Source of Contamination vs. Actual Contamination

The activities listed in Table 2 are those that typically use, produce, or store contaminants of concern, which, <u>if managed improperly</u>, are potential sources of contamination (PSC).

It is important to understand that a release may never occur from the potential source of contamination provided facilities are using best management practices (BMPs). If BMPs are in place, the actual risk may be lower than the threat ranking identified in Table 2. Many potential sources of contamination are regulated at the federal, state and/or local levels, to further reduce the risk.

Table 2: Land Use in the Protection Areas (Zones I and II)

For more information, refer to Appendix B: Regulated Facilities within the Water Supply Protection Area

Land Uses	Quantity	Threat	Zone II #	Potential Contaminant Sources*
Commercial				
Body Shops	1	Н	556	Vehicle paints, solvents, and primer products: improper management
Service Stations/ Auto Repair Shops	3	Н	556	Automotive fluids and solvents: spills, leaks, or improper handling
Cemeteries	1	M	556	Over-application of pesticides: leaks, spills, improper handling; historic embalming fluids
Golf Courses	1	M	556	Fertilizers or pesticides: over-application or improper handling
Industrial				
Electronics/ Electrical Manufacturers	1	Н	556	Chemicals and process wastes: spills, leaks, or improper handling or storage
Industry/Industrial Parks	3	Н	556	Industrial chemicals and metals: spills, leaks, or improper handling or storage
Residential				
Fuel Oil Storage (at residences)	Numerous	M	Both	Fuel oil: spills, leaks, or improper handling
Lawn Care/Gardening	Numerous	M	Both	Pesticides: over-application or improper storage and disposal
Septic Systems/Cesspools	Numerous	M	Both	Hazardous chemicals: microbial contaminants, and improper disposal
Miscellaneous				
Aboveground Storage Tanks	2	M	556	Spills, leaks, or improper handling of materials stored in tanks
Oil or Hazardous Material Sites	1		556	Tier Classified Oil or Hazardous Materials Sites are not ranked due to their site-specific character. Individual sites are identified in Appendix B.
Schools, Colleges, and Universities	1	М	556	Fuel oil, laboratory, art, photographic, machine shop, and other chemicals: spills, leaks, or improper handling or storage
Small Quantity Hazardous Waste Generators	5	M	556	Hazardous materials and waste: spills, leaks, or improper handling or storage

Land Uses	Quantity	Threat	Zone II #	Potential Contaminant Sources*
Miscellaneous				
Stormwater Drains/ Retention Basins	Numerous	L	556	Debris, pet waste, and chemicals in stormwater from roads, parking lots, and lawns
Transmission Line Rights- of-Way: electric	1	L	556	Corridor maintenance pesticides: over-application or improper handling; construction
Transportation Corridors	1	M	556	Fuels and other hazardous materials: accidental leaks or spills; pesticides: over-application or improper handling
Very Small Quantity Hazardous Waste Generators	4	L	556	Hazardous materials and waste: spills, leaks, or improper handling or storage

#### **Table 2 Notes:**

- 1. When specific potential contaminants are not known, typical potential contaminants or activities for that type of land use are listed. Facilities within the watershed may not contain all of these potential contaminant sources, may contain other potential contaminant sources, or may use Best Management Practices to prevent contaminants from reaching drinking water supplies.
- 2. For more information on regulated facilities, refer to Appendix B: Regulated Facilities within the Water Supply Protection Area information about these potential sources of contamination.
- 3. For information about Oil or Hazardous Materials Sites in your protection areas, refer to Appendix C: Tier Classified Oil and/or Hazardous Material Sites.
- \* THREAT RANKING The rankings (high, moderate or low) represent the relative threat of each land use compared to other PSCs. The ranking of a particular PSC is based on a number of factors, including: the type and quantity of chemicals typically used or generated by the PSC; the characteristics of the contaminants (such as toxicity, environmental fate and transport); and the behavior and mobility of the pollutants in soils and groundwater.
- ✓ Educate local businesses on Massachusetts floor drain requirements. See brochure "Industrial Floor Drains" for more information.
- **5. Presence of Oil or Hazardous Material Contamination Sites** The Zone II for the Frost Road Wells contains a DEP Tier Classified Oil and/or Hazardous Material Release Site indicated on the map as Release Tracking Numbers 2 0010348. Refer to the attached map and Appendix 3 for more information.

## Oil or Hazardous Material Contamination Sites Recommendation:

- ✓ Monitor progress on any ongoing remedial action conducted for the known oil or contamination sites.
- **6. Protection Planning** Currently, the Town is in the process of adopting water supply protection controls. When the process is complete, they will be reviewed to see that they meet DEP's Wellhead Protection regulations 310 CMR 22.21(2). Protection planning protects drinking water by managing the and area that supplies water to a well. A Wellhead Protection Plan coordinates community efforts, identifies protection strategies, establishes a timeframe for implementation, and provides a forum for public participation. There are resources available to help communities develop a plan for protecting drinking water supply wells.

## **Protection Planning Recommendations:**

- ✓ Develop a Wellhead Protection Plan. Establish a protection team, and refer them to http://mass.gov/dep/brp/dws/protect.htm for a copy of DEP's guidance, "Developing a Local Wellhead Protection Plan".
- ✓ Coordinate efforts with the Town of Tyngsboro to include Dracut's source protection areas in local wellhead protection controls. If Tyngsboro's local wellhead protection controls do not meet the current MA Wellhead Protection Regulations 310 CMR 22.21(2) request that the Town adopt controls that meet 310 CMR 22.21(2). For more information on DEP land use controls see http://mass.gov/dep/brp/dws/protect.htm.

## Top 5 Reasons to Develop a Local Wellhead Protection Plan

- Reduces Risk to Human Health
- **②** Cost Effective! Reduces or Eliminates Costs Associated With:
- Increased groundwater monitoring and treatment
- Water supply clean up and remediation
- Replacing a water supply
- Purchasing water
- Supports municipal bylaws, making them less likely to be challenged
- **4** Ensures clean drinking water supplies for future generations
- **9** Enhances real estate values clean drinking water is a local amenity. A community known for its great drinking water in a place people want to live and businesses want to locate.

- ✓ If local controls do not regulate floor drains, be sure to include floor drain controls that meet 310 CMR 22.21(2).
- ✓ Work with town boards to review and provide recommendations on proposed development within your water supply protection areas. To obtain information on build-out analyses for the town, see the Executive Office of Environmental Affairs' community preservation web site, http://commpres.env.state.ma.us/.

Other land uses and activities within the Zone II are included in Table 2. Refer to Table 2 and Appendix 2 for more information about these land uses.

Identifying potential sources of contamination is an important initial step in protecting your drinking water sources. Further local investigation will provide more in-depth information and may identify new land uses and activities that are potential sources of contamination. Once potential sources of contamination are identified, specific recommendations like those below should be used to better protect your water supply.

# When you wash your car in the driveway, <u>Remember</u> you're not just washing your car in the driveway.



All the soap, seum, and oily grit runs along the curb. Then into a storm drain and directly into our lakes, rivers, and streams. And that causes pollution which is unhealthy for everyone. So how do you avoid this whole mess? Easy! Wash your car on the grass or gravel instead of the street. Or better yet, take it to a car wash where the water gets treated or recycled.

The Massachusetts Department of Environmental Projection One Writer Street Rosson, Ma. 02108

## Section 3: Source Water Protection Conclusions and Recommendations

## **Current Land Uses and Source Protection:**

As with many water supply protection areas, the system Zone IIs contain potential sources of contamination. However, source protection measures reduce the risk of actual contamination, as illustrated in Figure 2. The water supplier is commended for taking an active role in promoting source protection measures in the Water Supply Protection Areas through:

- New buildings for the Frost Road Wells #1 and #3.
- Development of a local wellhead protection bylaw
- Well monitoring through an automatic SCADA computer system.

## **Source Protection Recommendations:**

To better protect the sources for the future:

- ✓ Inspect the Zone I regularly, and when feasible, remove any non-water supply activities.
- ✓ Educate residents on ways they can help you to protect drinking water sources.
- ✓ Work with emergency response teams to ensure that they are aware of the stormwater drainage in your Zone II and to cooperate on responding to spills or accidents.
- ✓ Partner with local businesses to ensure the proper storage, handling, and disposal of hazardous materials.

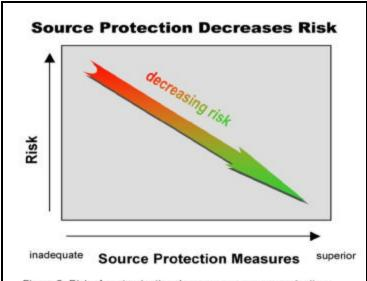


Figure 2: Risk of contamination decreases as source protection increases. This is true for public water systems of any susceptibility ranking, whether High, Moderate, or Low.

**Table 3: Current Protection and Recommendations** 

<b>Protection Measures</b>	Status	Recommendations
Zone I		
Does the Public Water Supplier (PWS) own or control the entire Zone I?	NO	All are owned and controlled except for New Boston Well #1 (03G). Notify residents within the Zone I and follow Best Management Practices (BMP's) that focus on good housekeeping, spill prevention, and operational practices to reduce the use and release of hazardous materials.
Is the Zone I posted with "Public Drinking Water Supply" Signs?	YES	Additional economical signs are available from the Northeast Rural Water Association (802) 660-4988.
Is Zone I regularly inspected?	YES	Continue daily inspections of drinking water protection areas.
Are water supply-related activities the only activities within the Zone I?	NO	Continue monitoring non-water supply activities in Zone I of New Boston Well #1 (03G).
Municipal Controls (Zoning Bylaws, Heal	th Regulation	ons, and General Bylaws)
Does the municipality have Wellhead Protection Controls that meet 310 CMR 22.21(2)?	NO	Submit final "Aquifer Protection District" bylaw to DEP to ensure that it meets DEP's requirements for wellhead protection. Refer to www.state.ma.us/dep/brp/dws/ for model bylaws and health regulations, and current regulations.
Do neighboring communities protect the Zone II areas extending into their communities?	NO	Work with neighboring municipalities to include Zone IIs in their wellhead protection controls.
Planning		
Does the PWS have a Wellhead Protection Plan?	NO	Develop a wellhead protection plan. Follow "Developing a Local Wellhead Protection Plan" available at: www.state.ma. us/dep/brp/dws/.
Does the PWS have a formal "Emergency Response Plan" to deal with spills or other emergencies?	YES	Augment plan by developing a joint emergency response plan with fire department, Board of Health, DPW, and local and state emergency officials. Coordinate emergency response drills with local teams.
Does the municipality have a wellhead protection committee?	NO	Establish committee; include representatives from citizens' groups, neighboring communities, and the business community.
Does the Board of Health conduct inspections of commercial and industrial activities?	NO	For more guidance see "Hazardous Materials Management: A Community's Guide" at www.state.ma.us/dep/brp/dws/files/hazmat.doc
Does the PWS provide wellhead protection education?	NO	Aim efforts at residential, commercial, industrial and municipal uses within the Zone II.

- ✓ Monitor progress on any ongoing remedial action conducted for the known oil or hazardous materials contamination site.
- ✓ Develop and implement a Wellhead Protection Plan.

#### **Conclusions:**

These recommendations are only part of your ongoing local drinking water source protection. Additional source protection recommendations are listed in Table 3, the Key Issues above, and Appendix A.

DEP staff, informational documents, and resources are available to help you build on this SWAP report as you continue to improve drinking water protection in your community. Grants and loans are available through the Drinking Water State Revolving Loan Fund, the Clean Water State Revolving Fund, and other sources. For more information on grants and loans, visit the Bureau of Resource Protection's Municipal Services web site at: http://mass.gov/dep/brp/mf/mfpubs. htm.

The assessment and protection recommendations in this SWAP report are provided as a tool to encourage community discussion, support ongoing source protection efforts, and help set local drinking water protection priorities. Citizens and community officials should use this SWAP report to spur discussion of local drinking water protection measures. The water supplier should supplement this SWAP report with local information on potential sources of contamination and land uses. Local information should be maintained and updated periodically to reflect land use changes in the Zone II. Use this information to set priorities, target inspections, focus education efforts, and to develop a long-term drinking water source protection plan.

## **Section 4: Appendices**

- A. Protection Recommendations
- B. Regulated Facilities within the Water Supply Protection Area
- C. Table of Tier Classified Oil and/or Hazardous Material Sites within the Water Supply Protection Areas
- D. Additional Documents on Source Protection

## For More Information

Contact Anita Wolovick in DEP's Wilmington Office at (978) 661-7768 for more information and assistance on improving current protection measures.

Copies of this report have been provided to the public water supplier, board of health, and the town.

#### What is a Zone III?

A Zone III (the secondary recharge area) is the land beyond the Zone II from which surface and ground water drain to the Zone II and is often coincident with a watershed boundary.

The Zone III is defined as a secondary recharge area for one or both of the following reasons:

- The low permeability of underground water bearing materials in this area significantly reduces the rate of groundwater and potential contaminant flow into the Zone II.
- 2. The groundwater in this area discharges to a surface water feature such as a river, rather than discharging directly into the aquifer.

The land uses within the Zone III are assessed only for sources that are shown to be groundwater under the direct influence of surface water.

## **Additional Documents:**

To help with source protection efforts, more information is available by request or online at mass.gov/dep/brp/dws including:

- 1. Water Supply Protection Guidance Materials such as model regulations, Best Management Practice information, and general water supply protection information.
- 2. MA DEP SWAP Strategy
- 3. Land Use Pollution Potential Matrix
- 4. Draft Land/Associated Contaminants Matrix

## APPENDIX B – Table of Tier Classified Oil and/or Hazardous Material Sites within Dracut Water Supply Protection Areas

DEP's datalayer depicting oil and/or hazardous material (OHM) sites is a statewide point data set that contains the approximate location of known sources of contamination that have been both reported and classified under Chapter 21E of the Massachusetts General Laws. Location types presented in the layer include the approximate center of the site, the center of the building on the property where the release occurred, the source of contamination, or the location of an on-site monitoring well. Although this assessment identifies OHM sites near the source of your drinking water, the risks to the source posed by each site may be different. The kind of contaminant and the local geology may have an effect on whether the site poses an actual or potential threat to the source.

The DEP's Chapter 21E program relies on licensed site professionals (LSPs) to oversee cleanups at most sites, while the DEP's Bureau of Waste Site Cleanup (BWSC) program retains oversight at the most serious sites. This privatized program obliges potentially responsible parties and LSPs to comply with DEP regulations (the Massachusetts Contingency Plan – MCP), which require that sites within drinking water source protection areas be cleaned up to drinking water standards.

For more information about the state's OHM site cleanup process to which these sites are subject and how this complements the drinking water protection program, please visit the BWSC web page at <a href="http://www.state.ma.us/dep/bwsc">http://www.state.ma.us/dep/bwsc</a>. You may obtain site -specific information two ways: by using the BWSC Searchable Sites database at <a href="http://:www.state.ma.us/dep/bwsc/sitellst.htm">http://:www.state.ma.us/dep/bwsc/sitellst.htm</a>, or you may visit the DEP regional office and review the site file. These files contain more detailed information, including cleanup status, site history, contamination levels, maps, correspondence and investigation reports, however you must call the regional office in order to schedule an appointment to view the file.

The table below contains the list of Tier Classified oil and/or Hazardous Material Release Sites that are located within your drinking water source protection area.

**Table 1**: Bureau of Waste Site Cleanup Tier Classified Oil and/or Hazardous Material Release Sites (Chapter 21E Sites) - Listed by Release Tracking Number (RTN).

RTN	Release Site Address	Town	Contaminant Type
2-0010348	11 12 Waterway Place	Tyngsborough	Hazardous Material

For more location information, please see the attached map. The map lists the release sites by Release Tracking Number (RTN).